

NR-20-12

June 02, 2020

Velocity Announces Discovery of New Gold Zone and High-Grade Gold Drill Results from Obichnik Gold Project, Bulgaria

Highlights include:

Drill hole ODD-038; 13.7m @ 7.48 g/t gold including 9.6m @ 10.53 g/t gold Drill hole ODD-039; 24.5m @ 4.53 g/t gold including 9.0m @ 7.35 g/t gold Discovery Hole ODD-045 at Sivri Tepe; 3.6m @ 3.72 g/t gold

Vancouver, British Columbia – Velocity Minerals Ltd. (TSX.V: VLC) ("**Velocity**" or the "**Company**") announces that it has received results from 14 additional drill holes from its Obichnik gold project ("Obichnik"), Bulgaria. Results include the first drill test of the Sivri Tepe target, located approximately 400m to the west of the established Durusu Tepe zone. The Sivri Tepe discovery highlights the potential to significantly expand the extent of, near-surface, high-grade mineralization at Obichnik. Additional drill holes are planned as near-term follow-up.

Highlights include:

- Multiple intercepts from near surface at the Durusu zone including seven significant intercepts reported from drill hole ODD-038 indicating the presence of a robust gold rich system; highlights include 13.7m grading 7.48 g/t gold (top-cut¹), including 9.6m grading 10.53 g/t gold (top cut¹) (Figure 1, Table 2).
- Discovery of gold mineralization at the Sivri Tepe target, located approximately 400m west of the Durusu zone. The first drill hole (ODD-045) intersected mineralization from near surface; 3.6m grading 3.72 g/t gold (Table 1).
- In ODD-039, drilling intersected 24.5m from surface, grading 4.53 g/t gold (top-cut¹), including 9.0m grading 7.35 g/t gold (top-cut¹) (Figure 2, Table 2).

Velocity has an option to earn a 70% interest in the Obichnik property, located approximately 25km southeast of the central gold processing plant, which forms a key part of the Company's 'hub & spoke' development model. Velocity aims to complete an initial NI 43-101 mineral resource estimate during 2020.

"Drilling at Obichnik continues to intersect high-grade, near-surface mineralization and this batch of results continues that trend with multiple high-grade intersections," stated Keith Henderson, Velocity's President and CEO. "It is especially encouraging that we have stepped-out approximately 400m to the

NR-20-12 Continued

west and have been able to discover new gold mineralization in excess of 3 g/t close to surface. We look forward to testing additional anomalies in this area."

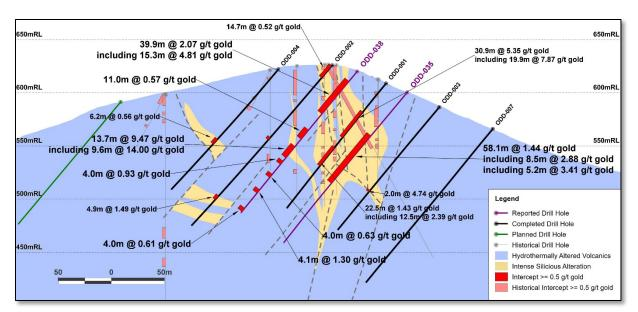


Figure 1: Cross section at Durusu showing uncut results for drill holes ODD-035 and -038.

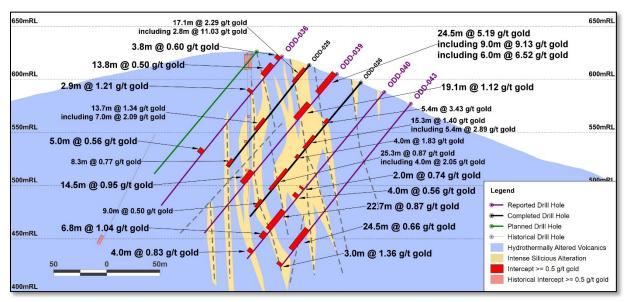


Figure 2: Cross section at Durusu showing uncut results for drill holes ODD-036, ODD-039, -040, and -043.

Drill hole ID	From (m)	To (m)	Interval (m)	Gold (g/t) Un-cut	Gold (g/t) 20g/t Top-cut
ODD-045	5.8	9.4	3.6	3.72	
ODD-045	22.0	24.9	2.9	0.51	

Table 1: New Sivri Tepe Target Drill Results at Obichnik Project

The drill intersections disclosed here have not yet been included in a resource model and true thickness of mineralization has not yet been determined. Drill holes are designed to intersect mineralization perpendicular or close to perpendicular. Drill intersections in this news release are calculated using a top-cut of 20g/t gold, a 0.2g/t gold trigger, a minimum 0.5g/t gold composite, and a maximum of 3 metres consecutive waste.

Drill hole ID	From (m)	To (m)	Interval (m)	Gold (g/t) Un-cut	Gold (g/t) 20g/t Top-cut		
ODD-030	53.1	55.5	2.4	1.62			
ODD-031	No significant intercepts						
ODD-032	54.9	57.2	2.3	0.81			
ODD-033	Results pending						
ODD-034	No significant intercepts						
ODD-035	53.3	111.4	58.1	1.44			
including	61.8	70.3	8.5	2.88			
including	92.4	97.6	5.2	3.41			
ODD-036	1.5	5.3	3.8	0.60			
ODD-036	11.5	25.3	13.8	0.50			
ODD-036	42.8	45.7	2.9	1.21			
ODD-036	114.6	119.6	5.0	0.56			
ODD-037	Results pending						
ODD-038	12.0	51.9	39.9	2.07			
including	16.1	31.4	15.3	4.81			
ODD-038	71.6	82.6	11.0	0.57			
ODD-038	91.6	105.3	13.7	9.47	7.48		
including	95.7	105.3	9.6	14.00	10.53		
ODD-038	109.3	113.3	4.0	0.93			
ODD-038	125.3	129.3	4.0	0.63			
ODD-038	144.1	148.2	4.1	1.30			
ODD-038	166.5	170.5	4.0	0.61			
ODD-039	0.8	25.3	24.5	5.19	4.53		
including	3.3	12.3	9.0	9.13	7.35		
including	16.3	22.3	6.0	6.52			
ODD-039	38.1	57.2	19.1	1.12			
ODD-039	121.2	135.7	14.5	0.95			
ODD-040	118.0	120.0	2.0	0.74			
ODD-040	126.0	130.0	4.0	0.56			
ODD-040	146.4	169.1	22.7	0.87			
ODD-040	173.0	179.8	6.8	1.04			
ODD-040	193.3	197.3	4.0	0.83			
ODD-041	48.5	50.7	2.2	0.93			
ODD-041	88.8	94.8	6.0	0.84			
ODD-041	112.8	119.7	6.9	1.52			
ODD-042	68.2	80.2	12.0	4.33	2.66		
including	76.2	80.2	4.0	31.83	7.45		
ODD-042	98.0	118.8	20.8	1.91			
ODD-043	152.8	177.3	24.5	0.66			
ODD-043	193.2	196.2	3.0	1.36			
ODD-044	No significant intercepts						

Table 1: Durusu Target Drill Results at Obichnik Project

The drill intersections disclosed here have not yet been included in a resource model and true thickness of mineralization has not yet been determined. Drill holes are designed to intersect mineralization perpendicular or close to perpendicular. Drill intersections in this news release are calculated using a top-cut of 20g/t gold, a 0.2g/t gold trigger, a minimum 0.5g/t gold composite, and a maximum of 3 metres consecutive waste.

NR-20-12 Continued

Note 1. Top cutting is applied when samples return analysis in excess of 20 g/t gold; in drill hole ODD-038, 2 samples were top cut from grades of 22.7 g/t gold and 45.0 g/t gold. In drill hole ODD-039, 2 samples were top cut from grades of 22.0 g/t gold and 34.0 g/t gold. In drill hole ODD-42, 1 sample was top cut from a grade of 117.5 g/t gold.

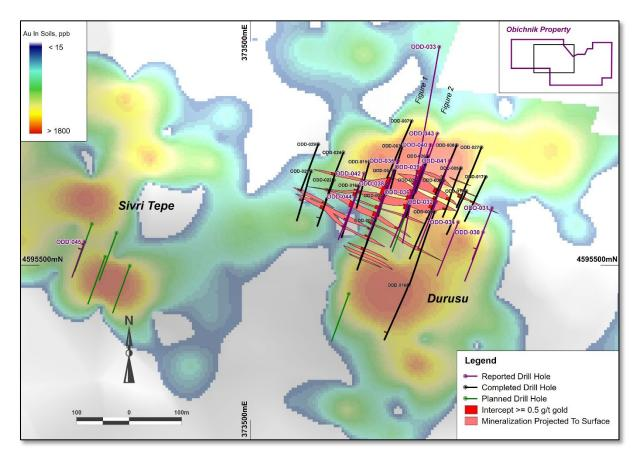


Figure 3: Western portion of the Obichnik Project, highlighting exploration at the Durusu and Sivri Tepe targets.

Quality Assurance / Quality Control

Velocity have not assessed the Quality Assurance / Quality Control (QAQC) of historical results and as such historical results are not consistent with the standards of disclosure defined by NI 43-101 and may not necessarily be consistent with CIM best practice with respect to reporting.

The work program at Obichnik was designed and is supervised by Stuart A. Mills, CGeol, the Company's Vice-President Exploration, who is responsible for all aspects of the work, including the quality control/quality assurance program. On-site personnel at the project rigorously collect and track samples which are then security sealed and shipped to ALS Global laboratory in Romania. Samples used for the results described herein are prepared and analyzed by fire assay using a 30-gram charge in compliance with industry standards at ALS' Romanian laboratory. A sample split of the milled material is shipped to ALS' Irish laboratory for multi-element analysis using an inductively coupled Mass Spectrometer. Field duplicate samples, blanks and independent controlled reference material (standards) are added to every batch. Drill intersections in this news release are calculated using a 0.2 g/t gold trigger, a minimum 0.5 g/t gold composite, and a maximum of 3 metres consecutive waste.

Qualified Person

The technical content of this release has been approved for disclosure by Stuart A. Mills, BSc, MSc, CGeol, a Qualified Person as defined by NI 43-101 and the Company's Vice President Exploration. Mr. Mills is not independent of the Company.

About Velocity Minerals Ltd.

Velocity is a gold exploration and development company focused on southeastern Bulgaria. Velocity's strategy is to develop a low cost centralized 'Hub & Spoke' operation whereby multiple projects within this emerging gold district produce gold concentrates for trucking to a central processing plant for production of doré. The Company envisions staged open pit mining of satellite deposits and processing in a currently operating carbon-in-leach (CIL) plant. Velocity has a 70% joint venture interest in the Tintyava prospecting licence, which includes the Rozino gold project, and has entered into option agreements to earn a 70% interest in the Obichnik, Makedontsi and Sedefche gold projects, with Gorubso, an established and respected mining company in Bulgaria. Velocity's management and board includes mining industry professionals with combined experience spanning Europe, Asia, and the Americas as employees of major mining companies as well as founders and senior executives of junior to mid-tier public companies. The team's experience includes all aspects of mineral exploration, resource definition, feasibility, finance, mine construction and mine operation as well as a track record in managing publicly listed companies.

About Bulgaria

Bulgaria is a member of NATO (2004) and a member of the European Union (2007). The local currency (BGN) has been tied to the Euro since 1999 (1.956 BGN/EUR). The country is served by modern European infrastructure including an extensive network of paved roads. Bulgaria boasts an exceptionally low corporate tax rate of only 10%. The country's education system is excellent with good availability of experienced mining professionals in a favourable cost environment. Foreign mining companies are successfully operating in Bulgaria. The country's mining law was established in 1999 and updated in 2011. Mining royalties are low and compare favourably with more established mining countries.

On Behalf of the Board of Directors "Keith Henderson"

President & CEO

For further information, please contact:

Keith Henderson Phone: +1-604-484-1233 E-mail: info@velocityminerals.com Web: www.velocityminerals.com

Neither the TSX Venture Exchange nor its Regulation Services Provider (as that term is defined in policies of the TSX Venture Exchange) accepts responsibility for the adequacy or accuracy of this release.

CAUTIONARY STATEMENT REGARDING FORWARD-LOOKING INFORMATION:

This news release includes certain "forward-looking statements" under applicable Canadian securities legislation. Forward-looking statements include, but are not limited to, statements with respect to: future exploration and

testing carried out on the Momchil property; use of funds; and the future business and operations of Velocity. Often, but not always, forward looking statements can be identified by words such as "pro forma", "plans", "expects", "may", "should", "budget", "scheduled", "estimates", "forecasts", "intends", "anticipates", "believes", "potential" or variations of such words including negative variations thereof, and phrases that refer to certain actions, events or results that may, could, would, might or will occur or be taken or achieved. Forward looking information involves known and unknown risks, uncertainties and other factors which may cause the actual results, performance or achievements of the Company to differ materially from any future results, performance or achievements expressed or implied by the forward-looking information. Such risks and other factors include, among others, operating and technical difficulties in connection with mineral exploration and development and mine development activities for the Momchil property, including the geological mapping, prospecting and sampling programs for the projects, the fact that the Company's interests in the Momchil property is only an option and there is no guarantee that the interest, if earned, will be certain, actual results of exploration activities, including the program, estimation or realization of mineral reserves and mineral resources, the timing and amount of estimated future production, costs of production, capital expenditures, the costs and timing of the development of new deposits, the availability of a sufficient supply of water and other materials, requirements for additional capital to fund the Company's business plan, future prices of precious metals, changes in general economic conditions, changes in the financial markets and in the demand and market price for commodities, possible variations in ore grade or recovery rates, possible failures of plants, equipment or processes to operate as anticipated, accidents, labour disputes and other risks of the mining industry, delays in obtaining governmental and regulatory approvals (including of the TSX Venture Exchange), permits or financing or in the completion of development or construction activities, changes in laws, regulations and policies affecting mining operations, hedging practices, currency fluctuations, title disputes or claims limitations on insurance coverage and the timing and possible outcome of pending litigation, environmental issues and liabilities, risks related to joint venture operations, and risks related to the integration of acquisitions, as well as those factors discussed under the heading. "Risk Factors" in the Company's annual management's discussion and analysis and other filings of the Company with the Canadian Securities Authorities, copies of which can be found under the Company's profile on the SEDAR website at www.sedar.com.

Readers are cautioned not to place undue reliance on forward looking information. The Company undertakes no obligation to update any of the forward-looking information in this news release or incorporated by reference herein, except as otherwise required by law.

- 30 -